

EDITORIAL



Dear readers.

After consultation with elected representative, residents, local partners, la Communauté de Communes Pays d'Opale adopted in December 2022 its territorial project for the next ten years aimed at planning and guiding its economic, social and environmental development.

"La Balade d'Hardinghen" that you are about to discover was created in this framework with the intention of preserving and promoting the sometimes well-hidden treasures found within our beautiful intermunicipal community. It is with a sense of wonder, as seen through the eyes of a child sharing a moment of complicity with their grandfather, that you will be guided along the paths of this commune.

I hope you will enjoy this interlude of well-being in the Pays d'Opale and that you will become wonderful ambassadors of it. Happy discovery,

Ludovic Loquet Président de la Communauté de Communes Pays d'Opale

Dear readers.

Welcome to the heart of the Parc naturel regional des Caps et Marais d'Opale!

Discover Hardinghen in a new way through the comic book «la Balade d'Hardinghen» and embark on an adventure full of surprises, emotions, and discoveries. This is a unique opportunity to fall in love with our region over and over again and be amazed by the diversity of our natural, cultural, and geological heritage.

This project, shared with the Communauté de Communes Pays d'Opale, embodies our deep commitment to the UNESCO Global Geopark label application, aiming to showcase our territory, which rightfully deserves this recognition. Enjoy the journey,



Sophie Warot-Lemaire Conseillère départementale Présidente du Parc naturel régional des Caps et Marais d'Opale

2



What geological treasure has made Hardinghen famous? Which families have left a mark in the history of the village? What elements make up the landscape and biodiversity?

This is what you will discover through this comic strip entitled Hardinghen's walk which invites you to a beautiful immersion in the company of the protagonists: Léandre and Hermine.

Wish you a great adventure!

This work has been carried out by the Parc naturel régional des Caps et Marais d'Opale and the Communauté de Communes du Pays d'Opale as part of the "Cross-Channel Geopark", a Franco-British project led by the PRNCMO and the Kent Downs AONB (Area of Outstanding Natural Beauty) to obtain the «UNESCO Global Geopark» label.

«UNESCO Global Geopark» label offers an international recognition of the geological heritage of the territory to enhance it and make it discover to the greatest number of people. Geology surrounds us, shapes our landscapes and conditions our daily lives: from hills to cliffs, from sand to building stones, from wet meadow flowers to bocage.



TO LEARN MORE ABOUT THE CROSS-CHANNEL GEOPARK

Les héros D'HARDINGHEN



LÉANDRE

Hello, my name is Léandre. I have always lived in Hardinghen, located between Marquise, Guînes et Licques. It is a discreet little place, with a lot of stories to tell!

I have always been proud to live here in the heart of this beautiful and preserved nature. Like my grandparents before me, I am committed to passing on my granddaughter this wealth of memories and stories that are so dear to me.



HERMINE

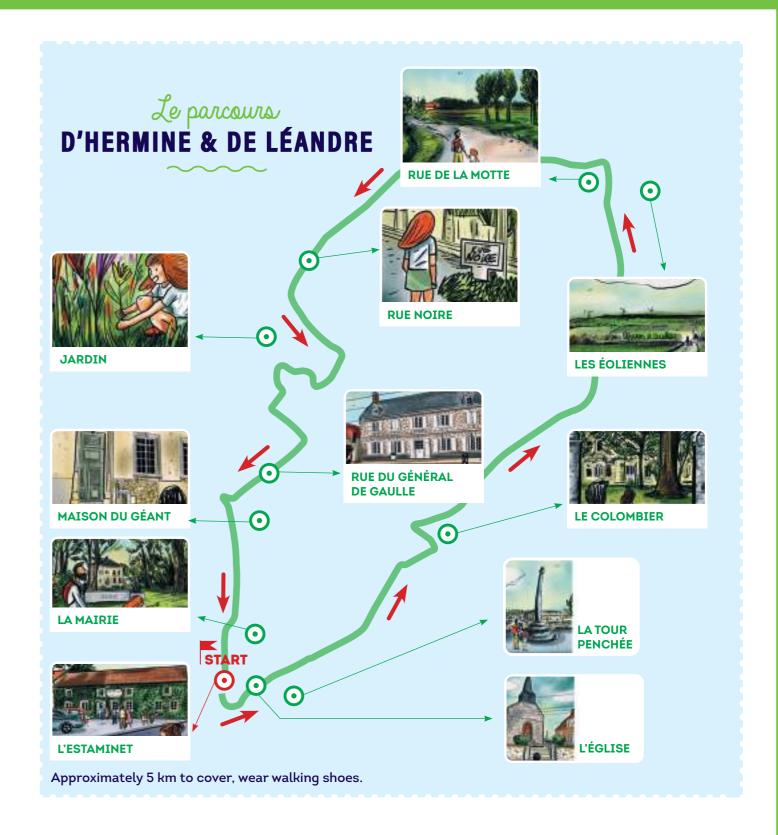
Hello! My name is Hermine and I am 9 years old. Do you know what? My grand-dad is the best in the whole world! He is super intelligent and he knows a lot of too cool things! When I go and visit him in his house in Hardinghen, it is party time! He's always telling me such great stories.



OUR THREE WEASELS

Here are our three little weasels! They will lead Hermine and her grandfather onto wonderful adventures through different landscapes of Hardinghen. Keep your eyes open! They will be with you along the way. But watch out! Sometimes, they do hide! Will you find them?

The characters are fictional, based on real events.



How can I obtain the comic book « LA BALADE D'HARDINGHEN »?

TO DOWNLOAD ON MY MOBILE:

HFRF



OR HERE:

www.parc-opale.fr www.paysdopale.fr

La balade D'HARDINGHEN




Script:

Parc naturel régional des Caps et Marais d'Opale, Communauté de Communes du Pays d'Opale and Emilie Frot

Illustrations, coloring, and layout by : Gregory Barek





































































































DID YOU KNOW THAT HORSES WERE USED TO EXTRACT THE COAL? THESE WORKHORSES WERE VERY BIG AND POWERFUL, WITH VERY BIG HOOVES!





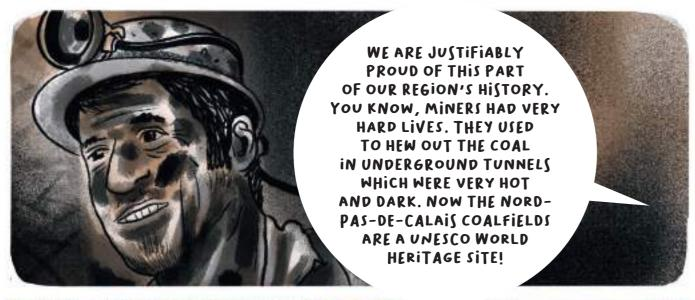
25




"RUE NOIRE", THAT MEANS BLACK STREET. BLACK. LIKE THE COAL DUST ON THE MINERS'FACES WHEN THEY CAME HOME FROM THE MINE.

You see, This is THE STREET THE MINERS WOULD WALK ALONG TO GO TO AND COME BACK FROM THE MINE WHERE THE COAL PITS WERE.


























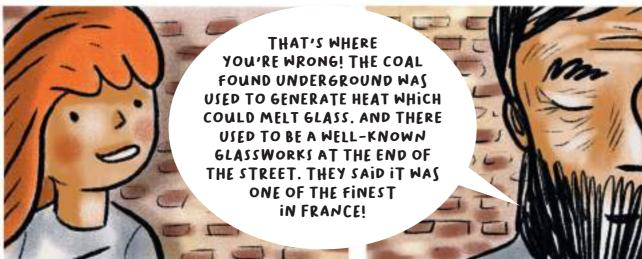
































































ACKNOWLEDGMENTS AND MANDATORY CREDITS

Thank you for your support and assistance in the creation of this comic book:

Danielle Nacry, Martial Herbert, Nathalie Telliez, mayor of Hardinghen

Dialogue : **Emilie Frot**

Illustrations, coloring, and layout by: Gregory Barek

Translation of content into English : **Jackie Eales**

Published and all rights reserved by :

PARC NATUREL RÉGIONAL DES CAPS ET MARAIS D'OPALE

24 rue Principale, 62142 LE WAST Website : www.parc-opale.fr

COMMUNAUTÉ DE COMMUNES PAYS D'OPALE

9 avenue de la Libération 62340 GUINES Website : www.paysdopale.fr







COMMUNAUTÉ DE COMMUNES PAYS D'OPALE

9 avenue de la Libération 62340 GUINES

www.paysdopale.fr

PARC NATUREL RÉGIONAL DES CAPS ET MARAIS D'OPALE

24 rue principale 62142 LE WAST www.parc-opale.fr

This comic book is co-funded by the European Regional Development Fund as part of the **Unesco Sites Across the Channel** project, with financial support from the European Interreg France (Channel) England Program



